

TRAIL SIGNAGE

Design Intent - Review Set 04/06/2020





TABLE OF CONTENTS

- 01 Trail System Map
- 02 Trail Sign Panel
- 03 Historic Main Street Trail
- 04 Saint Ambrose Cemetery Trail
- 05 Whitewood Trail
- 06 WhitewoodTrail (cont.)
- 07 Mount MoriahTrail
- 08 Presidential Neighborhood Trail
- 09 White Rocks Trail
- 10 Powerhouse Park Trail
- 11 Mickelson Trail
- 12 Homestake Trail
- 13 Homestake Trail (cont.)



Rapid City, SD 57701 Contact: Ray Berberich 605-430-5170 rberberich@bdtaid.com

417 Kansas City Street



Project:
Trail Signage

Prepared for:

The City of Deadwood Deadwood, South Dakota

Client Contact: Kevin Kuchenbecker

Historic Preservation Officer Department of Planning & Preservation 605-578-2082 Office 605-641-5568 Mobile kevin@cityofdeadwood.com

Date: 04/06/2020 Revisions:

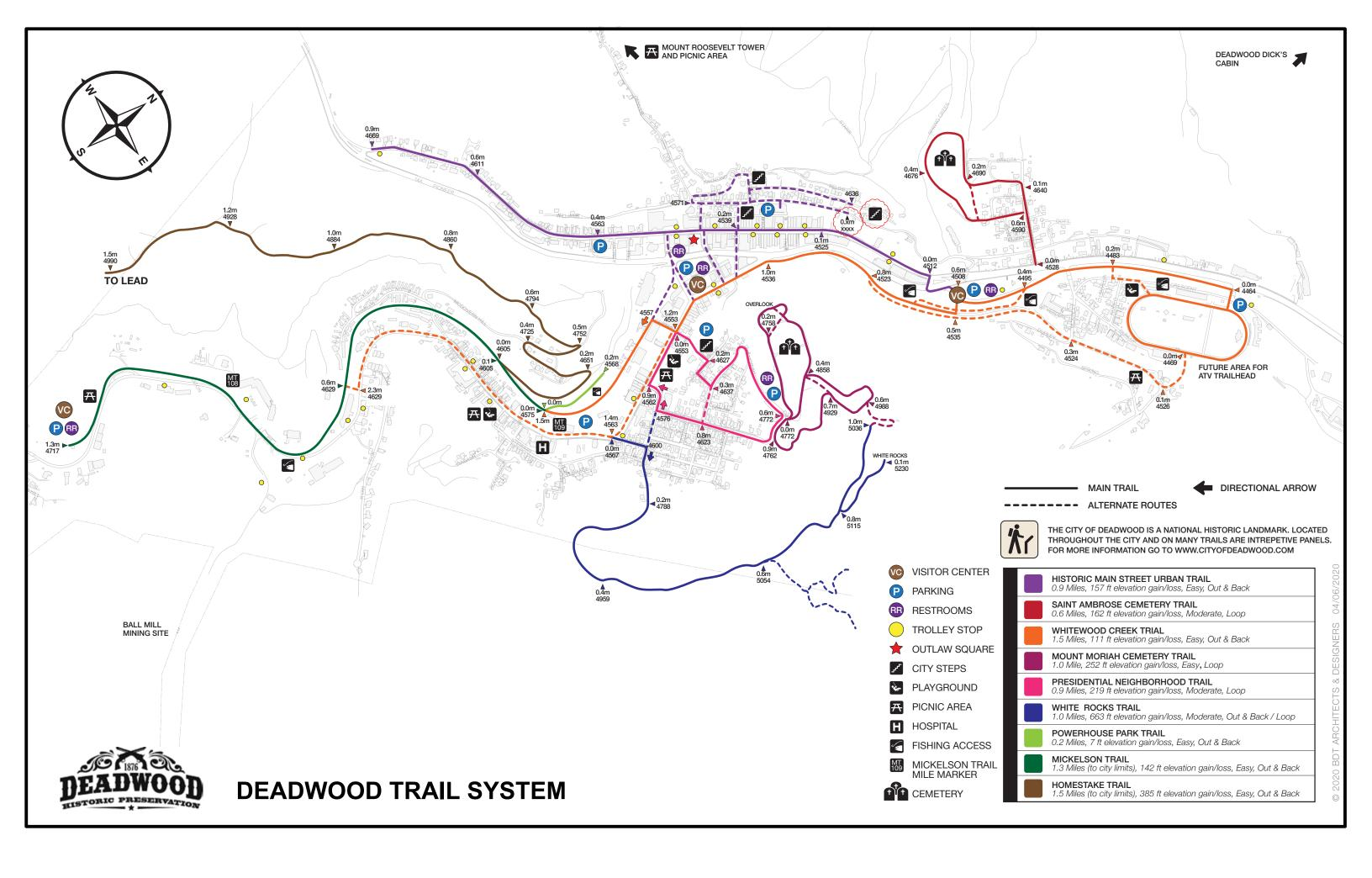
_

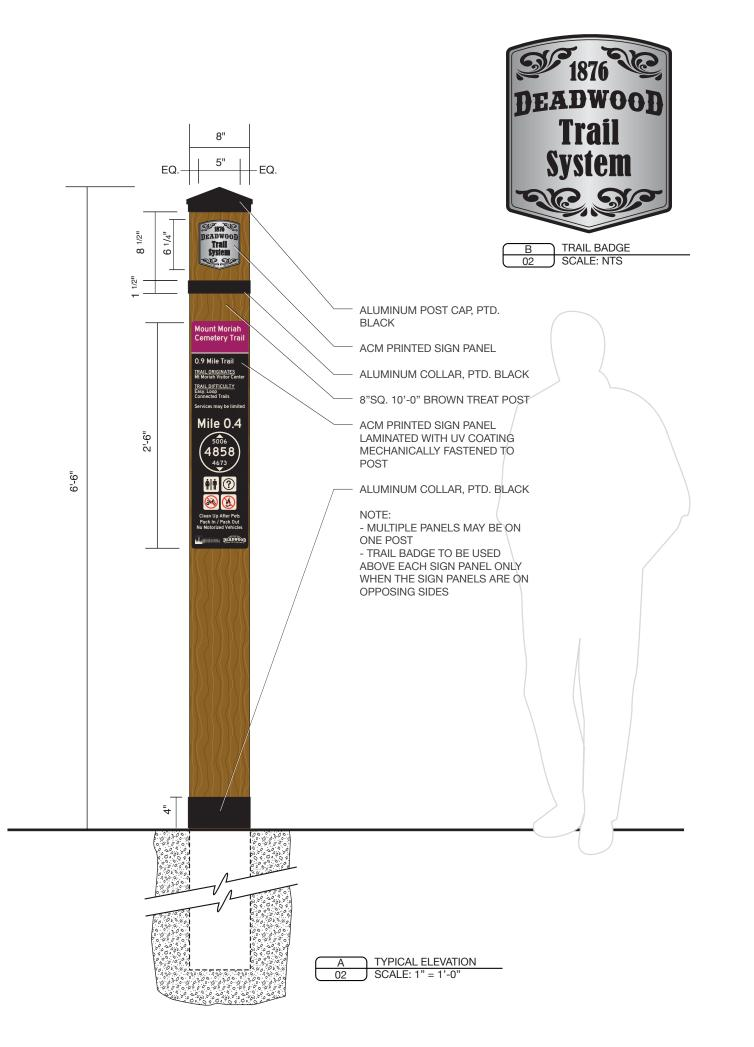
The sole purpose of all drawings is to express visual design intent only and is not intended for actual fabrication purposes. Reasonable effort and judgment has been made to interpret applicable MUTCD, ADA and other federal, state and local laws, rules, codes, ordinances and regulations as they apply to this project. Upon the awarded bid and/or acceptance of these design drawings the sign fabricator(s) and/or contractor(s) shall have complete and full responsibility for all final selected materials, engineering methods, fabrication methods, permitting, installation and to assure that the project and all sign types are in compliance. Verify all information provided. Shop drawings are required. When engineered drawings are required all drawings are to be sealed and signed by a Registered PE within the state where the project is located.

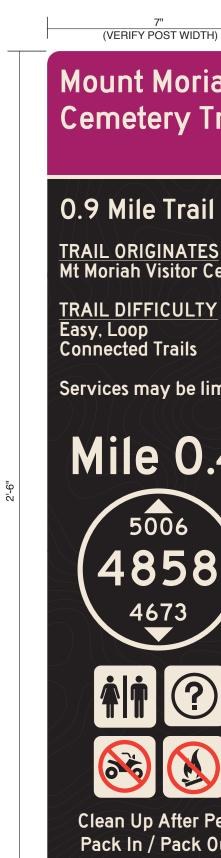
This document is the sole property of BDT Architects & Designers, Inc., and all drawing are protected under US copyright law. The reproduction, reuse and sales rights regarding the drawings and designs herein are expressly forbidden. It is submitted under a confidential relationship, for a special purpose, and the recipient, by accepting this document shall not be copied or reproduced in whole or in part, nor its contents revealed in any manner or to any person except for the purpose for which it was tendered, nor any special features peculiar to this design be incorporated in other projects.

Drawn by: RB

Design Intent Table of Contents

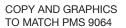












TRAIL COLOR. REFER TO PMS COLORS ON

THIS PAGE

ACM SIGN PRINTED SIGN PANEL W/ CLEAR **UV OVER LAMINATE**

TOPOGRAPHIC PATTERN, PMS BLACK 7C, TYP.

BACKGROUND TO BE PMS NEUTRAL BLACK

PMS 234C



PMS 2587C

PMS 9064C



PMS 200C



PMS 715C



PMS 213C



PMS Blue 072C



PMS 375C



PMS 7733C



PMS 731C



PROJECT COLORS SCALE: NTS





























ARCHITECTS & DESIGNERS

417 Kansas City Street Rapid City, SD 57701 Contact: Ray Berberich 605-430-5170 rberberich@bdtaid.com



Project: Trail Signage

Prepared for: The City of Deadwood

Deadwood, South Dakota Client Contact: Kevin Kuchenbecker

Historic Preservation Officer Department of Planning & Preservation 605-578-2082 Office 605-641-5568 Mobile kevin@cityofdeadwood.com

Date: 04/03/2020 Revisions:

The sole purpose of all drawings is to express visua design intent only and is not intended for actual fabrication purposes. Reasonable effort and judgment has been made to interpret applicable MUTCD, ADA and other federal, state and local laws rules, codes, ordinances and regulations as they apply to this project. Upon the awarded bid and/or acceptance of these design drawings the sign fabricator(s) and/or contractor(s) shall have complete and full responsibility for all final selected materials engineering methods, fabrication methods, permitting, installation and to assure that the projec and all sign types are in compliance. Verify all information provided. Shop drawings are required. When engineered drawings are required all drawings are to be sealed and signed by a Registered PE within the state where the project is located

& Designers, Inc., and all drawing are protected under US copyright law. The reproduction, reuse and sales rights regarding the drawings and designs herein are expressly forbidden. It is submitted under a confidential relationship, for a special purpose, and the recipient, by accepting this document shall not be copied or reproduced in whole or in part, nor its contents revealed in any manner or to any person except for the purpose for which it was tendered, nor any special features peculiar to this design be incorporated in other projects.

Drawn by: RB

Design Intent



Project: Trail Signage

Prepared for: The City of Deadwood Deadwood, South Dakota

Client Contact: Kevin Kuchenbecker Historic Preservation Officer Department of Planning & Preservation 605-578-2082 Office 605-641-5568 Mobile

kevin@cityofdeadwood.com

Date: 04/06/2020 Revisions:

The sole purpose of all drawings is to express visual design intent only and is not intended for actual fabrication purposes. Reasonable effort and judgment has been made to interpret applicable MUTCD, ADA and other federal, state and local laws, rules, codes, ordinances and regulations as they apply to this project. Upon the awarded bid and/or acceptance of these design drawings the sign fabricator(s) and/or contractor(s) shall have complete and full responsibility for all final selected materials, engineering methods, fabrication methods, permitting, installation and to assure that the project and all sign types are in compliance. Verify all and an sign types are in Compliance, verify an information provided. Shop drawings are required. When engineered drawings are required all drawings are to be sealed and signed by a Registered PE within the state where the project is located.

This document is the sole property of BDT Architects & Designers, Inc., and all drawing are protected under US copyright law. The reproduction, reuse and sales rights regarding the drawings and designs herein are expressly forbidden. It is submitted under a confidential relationship, for a special purpose, and the recipient, by accepting this document shall not be copied or reproduced in whole or in part, nor its contents revealed in any manner or to any person except for the purpose for which it was tendered, nor any special features peculiar to this design be incorporated in other projects.

Drawn by: RB

Mickelson Trail



0.9 Mile Trail

TRAIL ORIGINATES **Lower Main Street Visitor Center**

TRAIL DIFFICULTY Easy, Out & Back

Mile 0.0





Clean Up After Pets Pack In / Pack Out **No Motorized Vehicles**

RECREATION DEADWOOD

Historic Main St **Urban Trail**

0.9 Mile Trail

TRAIL ORIGINATES Lower Main Street **Visitor Center**

TRAIL DIFFICULTY Easy, Out & Back

Mile 0.1





Clean Up After Pets Pack In / Pack Out **No Motorized Vehicles**

RECREATION DEADWOOD

Historic Main St **Urban Trail**

0.9 Mile Trail

TRAIL ORIGINATES **Lower Main Street Visitor Center**

TRAIL DIFFICULTY Easy, Out & Back

Mile 0.2





Clean Up After Pets Pack In / Pack Out **No Motorized Vehicles**

RECREATION DEADWOOD

Historic Main St **Urban Trail**

0.9 Mile Trail

TRAIL ORIGINATES **Lower Main Street Visitor Center**

TRAIL DIFFICULTY Easy, Out & Back

Mile 0.4





Clean Up After Pets Pack In / Pack Out No Motorized Vehicles

RECREATION DEADWOOD

Historic Main St **Urban Trail**

0.9 Mile Trail

TRAIL ORIGINATES Lower Main Street Visitor Center

TRAIL DIFFICULTY Easy, Out & Back

Mile 0.6





Pack In / Pack Out **No Motorized Vehicles**

RECREATION DEADWOOD

Historic Main St Urban Trail

0.9 Mile Trail

TRAIL ORIGINATES **Lower Main Street Visitor Center**

TRAIL DIFFICULTY Easy, Out & Back

Mile 0.9





Clean Up After Pets Pack In / Pack Out No Motorized Vehicles

RECREATION DEADWOOD

Design Intent

03





Project: Trail Signage

Prepared for: The City of Deadwood Deadwood, South Dakota

Client Contact: Kevin Kuchenbecker Historic Preservation Officer Department of Planning & Preservation 605-578-2082 Office 605-641-5568 Mobile

kevin@cityofdeadwood.com

Date: 04/06/2020 Revisions:

The sole purpose of all drawings is to express visual design intent only and is not intended for actual fabrication purposes. Reasonable effort and judgment has been made to interpret applicable MUTCD, ADA and other federal, state and local laws, rules, codes, ordinances and regulations as they apply to this project. Upon the awarded bid and/or acceptance of these design drawings the sign fabricator(s) and/or contractor(s) shall have complete and full responsibility for all final selected materials, engineering methods, fabrication methods, permitting, installation and to assure that the project and all sign types are in compliance. Verify all information provided. Shop drawings are required. When engineered drawings are required all drawings are to be sealed and signed by a Registered PE within the state where the project is located.

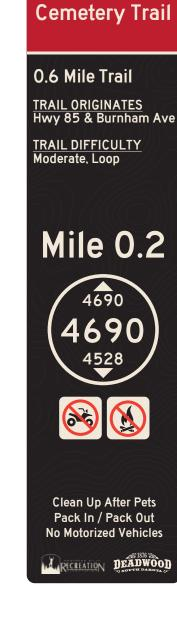
This document is the sole property of BDT Architects & Designers, Inc., and all drawing are protected under US copyright law. The reproduction, reuse and sales rights regarding the drawings and designs herein are expressly forbidden. It is submitted under a confidential relationship, for a special purpose, and the recipient, by accepting this document shall not be copied or reproduced in whole or in part, nor its contents revealed in any manner or to any person except for the purpose for which it was tendered, nor any special features peculiar to this design be incorporated in other projects.

Drawn by: RB

Design Intent Saint Ambrose Cemetery Trail







Saint Ambrose



Saint Ambrose

Cemetery Trail



1.5 Mile Trail

TRAIL ORIGINATES **Event Complex**

TRAIL DIFFICULTY Easy, Out & Back **Connected Trails**

Mile 0.0







Clean Up After Pets Pack In / Pack Out No Motorized Vehicles Stay on Designated Trails



Whitewood Creek Trail

1.5 Mile Trail

TRAIL ORIGINATES **Event Complex**

TRAIL DIFFICULTY Easy, Out & Back **Connected Trails**

Mile 0.0







Clean Up After Pets Pack In / Pack Out No Motorized Vehicles Stay on Designated Trails

LERECTION DEADWOOD

↑ Alternate Route

Whitewood **Creek Trail**

1.5 Mile Trail

TRAIL ORIGINATES **Event Complex**

TRAIL DIFFICULTY Easy, Out & Back **Connected Trails**

Mile 0.2









Alternate Route

Whitewood **Creek Trail**

1.5 Mile Trail

TRAIL ORIGINATES **Event Complex**

TRAIL DIFFICULTY Easy, Out & Back **Connected Trails**

Mile 0.2







Clean Up After Pets Pack In / Pack Out No Motorized Vehicles Stay on Designated Trails



Route

Alternate -

Whitewood Creek Trail

1.5 Mile Trail

TRAIL ORIGINATES **Event Complex**

TRAIL DIFFICULTY Easy, Out & Back **Connected Trails**

Mile 0.4









← Alternate Route

Whitewood Creek Trail

1.5 Mile Trail

TRAIL ORIGINATES **Event Complex**

TRAIL DIFFICULTY Easy, Out & Back **Connected Trails**

Mile 0.4







Pack In / Pack Out No Motorized Vehicles Stay on Designated Trails

RECREATION DEADWOOD

Alternate Route

Whitewood

Event Complex

Easy, Out & Back

Mile 0.6







Clean Up After Pets Pack In / Pack Out



Creek Trail

1.5 Mile Trail

TRAIL ORIGINATES

TRAIL DIFFICULTY **Connected Trails**









No Motorized Vehicles Stay on Designated Trails RECREATION DEADWOOD



417 Kansas City Street Rapid City, SD 57701

rberberich@bdtaid.com

Contact: Ray Berberich

605-430-5170

ARCHITECTS & DESIGNERS

Project: Trail Signage

Prepared for: The City of Deadwood Deadwood, South Dakota

Client Contact: Kevin Kuchenbecker Historic Preservation Officer Department of Planning & Preservation 605-578-2082 Office 605-641-5568 Mobile kevin@cityofdeadwood.com

Date: 04/06/2020 Revisions:

The sole purpose of all drawings is to express visual design intent only and is not intended for actual fabrication purposes. Reasonable effort and judgment has been made to interpret applicable MUTCD, ADA and other federal, state and local laws, rules, codes, ordinances and regulations as they apply to this project. Upon the awarded bid and/or acceptance of these design drawings the sign fabricator(s) and/or contractor(s) shall have complete and full responsibility for all final selected materials, engineering methods, fabrication methods, permitting, installation and to assure that the projec and all sign types are in compliance. Verify all information provided. Shop drawings are required.
When engineered drawings are required all drawings are to be sealed and signed by a Registered PE within the state where the project is located.

This document is the sole property of BDT Architects & Designers, Inc., and all drawing are protected under US copyright law. The reproduction, reuse and sales rights regarding the drawings and designs herein are expressly forbidden. It is submitted under a confidential relationship, for a special purpose, and the recipient, by accepting this document shall not be copied or reproduced in whole or in part, nor its contents revealed in any manner or to any person except for the purpose for which it was tendered, nor any special features peculiar to this design be incorporated in other projects.

Drawn by: RB

Design Intent Whitewood Creek Trail TRAIL DIFFICULTY Easy, Out & Back **Connected Trails**

Mile 0.8







Clean Up After Pets Pack In / Pack Out No Motorized Vehicles Stay on Designated Trails A RECREATION DEADWOOD

↑ Alternate Route

Whitewood Creek Trail

1.5 Mile Trail

TRAIL ORIGINATES **Event Complex**

TRAIL DIFFICULTY Easy, Out & Back **Connected Trails**

Mile 1.0







Clean Up After Pets Pack In / Pack Out No Motorized Vehicles Stay on Designated Trails RECREATION DEADWOOD

> **Alternate** Route

Presidential Neighborhood Trail

Whitewood Creek Trail

1.5 Mile Trail

TRAIL ORIGINATES **Event Complex**

TRAIL DIFFICULTY Easy, Out & Back **Connected Trails**

Mile 1.2









Clean Up After Pets Pack In / Pack Out No Motorized Vehicles Stay on Designated Trails

A RECREATION DEADWOOD

Whitewood **Creek Trail**



Whitewood Creek Trail

1.5 Mile Trail

TRAIL ORIGINATES **Event Complex**

TRAIL DIFFICULTY Easy, Out & Back **Connected Trails**

Mile 1.5











Pack In / Pack Out No Motorized Vehicles Stay on Designated Trails



♠ Mickelson Trail

Powerhouse Park Trail

Whitewood Creek Trail (Alternate Route)

2.3 Mile Trail

TRAIL ORIGINATES **Event Complex**

TRAIL DIFFICULTY Easy, Out & Back **Connected Trails**

Mile 1.4









Clean Up After Pets Pack In / Pack Out No Motorized Vehicles Stay on Designated Trails RECREATION DEADWOOD Whitewood Creek Trail

2.3 Mile Trail

TRAIL ORIGINATES Event Complex

TRAIL DIFFICULTY Easy, Out & Back Connected Trails

Mile 2.3







Clean Up After Pets Pack In / Pack Out No Motorized Vehicles Stay on Designated Trails



417 Kansas City Street Rapid City, SD 57701 (Alternate Route) Contact: Ray Berberich 605-430-5170



rberberich@bdtaid.com

ARCHITECTS & DESIGNERS

Project: Trail Signage

Prepared for: The City of Deadwood Deadwood, South Dakota

Client Contact: Kevin Kuchenbecker Historic Preservation Officer Department of Planning & Preservation 605-578-2082 Office 605-641-5568 Mobile

kevin@cityofdeadwood.com

Date: 04/06/2020 Revisions:

The sole purpose of all drawings is to express visual design intent only and is not intended for actual fabrication purposes. Reasonable effort and judgment has been made to interpret applicable MUTCD, ADA and other federal, state and local laws, rules, codes, ordinances and regulations as they apply to this project. Upon the awarded bid and/or acceptance of these design drawings the sign fabricator(s) and/or contractor(s) shall have complete and full responsibility for all final selected materials, engineering methods, fabrication methods, permitting, installation and to assure that the projec and all sign types are in compliance. Verify all and an signify by safe in Compliance, verify an information provided. Shop drawings are required. When engineered drawings are required all drawings are to be sealed and signed by a Registered PE within the state where the project is located.

This document is the sole property of BDT Architects & Designers, Inc., and all drawing are protected under US copyright law. The reproduction, reuse and sales rights regarding the drawings and designs herein are expressly forbidden. It is submitted under a confidential relationship, for a special purpose, and the recipient, by accepting this document shall not be copied or reproduced in whole or in part, nor its contents revealed in any manner or to any person except for the purpose for which it was tendered, nor any special features peculiar to this design be incorporated in other projects.

Drawn by: RB

Design Intent Whitewood Creek Trail

06

Mount Moriah Cemetery Trail

0.9 Mile Trail

TRAIL ORIGINATES Mt Moriah Visitor Center

TRAIL DIFFICULTY Easy, Loop **Connected Trails**

Services may be limited

Mile 0.0







Clean Up After Pets Pack In / Pack Out **No Motorized Vehicles**



(a-3)

▲ Mt Moriah

Cemetery Tr

Presidential Neighborhood Trail

Mount Moriah Cemetery Trail

0.9 Mile Trail

TRAIL ORIGINATES Mt Moriah Visitor Center

TRAIL DIFFICULTY Easy, Loop Connected Trails

Services may be limited

Mile 0.2

5010 4758





Clean Up After Pets Pack In / Pack Out No Motorized Vehicles



Mount Moriah Cemetery Trail

0.9 Mile Trail

TRAIL ORIGINATES Mt Moriah Visitor Center

TRAIL DIFFICULTY Easy, Loop Connected Trails

Services may be limited

Mile 0.4









Clean Up After Pets Pack In / Pack Out No Motorized Vehicles





Mount Moriah **Cemetery Trail**

0.9 Mile Trail

TRAIL ORIGINATES Mt Moriah Visitor Center

TRAIL DIFFICULTY Easy, Loop Connected Trails

Services may be limited

Mile 0.6







Clean Up After Pets Pack In / Pack Out **No Motorized Vehicles**





Mt Moriah Cemetery Tr

← White Rocks Trail

Mount Moriah Cemetery Trail

0.9 Mile Trail

TRAIL ORIGINATES Mt Moriah Visitor Center

TRAIL DIFFICULTY Easy, Loop Connected Trails

Services may be limited

Mile 0.7

5010 4929





Clean Up After Pets Pack In / Pack Out No Motorized Vehicles



Mt Moriah **Cemetery Tr**

0.9 Mile Trail

TRAIL ORIGINATES Mt Moriah Visitor Center

Mount Moriah

Cemetery Trail

TRAIL DIFFICULTY Easy, Loop Connected Trails

Services may be limited

Mile 0.9

5010 4762





Clean Up After Pets Pack In / Pack Out **No Motorized Vehicles**





Presidential Neighborhood Trail

Mt Moriah Cemetery Tr



417 Kansas City Street Rapid City, SD 57701 Contact: Ray Berberich 605-430-5170 rberberich@bdtaid.com



Project: Trail Signage

Prepared for: The City of Deadwood Deadwood, South Dakota

Client Contact: Kevin Kuchenbecker Historic Preservation Officer Department of Planning &

Preservation 605-578-2082 Office 605-641-5568 Mobile kevin@cityofdeadwood.com

Date: 04/06/2020 Revisions:

The sole purpose of all drawings is to express visua design intent only and is not intended for actual fabrication purposes. Reasonable effort and judgment has been made to interpret applicable MUTCD, ADA and other federal, state and local laws rules, codes, ordinances and regulations as they apply to this project. Upon the awarded bid and/or acceptance of these design drawings the sign fabricator(s) and/or contractor(s) shall have complete and full responsibility for all final selected materials, engineering methods, fabrication methods, permitting, installation and to assure that the projec and all sign types are in compliance. Verify all information provided. Shop drawings are required. When engineered drawings are required all drawings are to be sealed and signed by a Registered PE within the state where the project is located.

This document is the sole property of BDT Architects & Designers, Inc., and all drawing are protected under US copyright law. The reproduction, reuse and sales rights regarding the drawings and designs herein are expressly forbidden. It is submitted under a confidential relationship, for a special purpose, and the recipient, by accepting this document shall not be copied or reproduced in whole or in part, nor its contents revealed in any manner or to any person except for the purpose for which it was tendered, nor any special features peculiar to this design be incorporated in other projects.

Drawn by: RB

Design Intent Mount Moriah Cemetery Trial



Project: Trail Signage

Prepared for: The City of Deadwood Deadwood, South Dakota

Client Contact: Kevin Kuchenbecker Historic Preservation Officer Department of Planning & Preservation 605-578-2082 Office 605-641-5568 Mobile

kevin@cityofdeadwood.com

Date: 04/06/2020 Revisions:

The sole purpose of all drawings is to express visual design intent only and is not intended for actual fabrication purposes. Reasonable effort and judgment has been made to interpret applicable MUTCD, ADA and other federal, state and local laws, rules, codes, ordinances and regulations as they apply to this project. Upon the awarded bid and/or acceptance of these design drawings the sign fabricator(s) and/or contractor(s) shall have complete and full responsibility for all final selected materials, engineering methods, fabrication methods, permitting, installation and to assure that the projec and all sign types are in compliance. Verify all information provided. Shop drawings are required.
When engineered drawings are required all drawings are to be sealed and signed by a Registered PE within the state where the project is located.

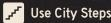
This document is the sole property of BDT Architects & Designers, Inc., and all drawing are protected under US copyright law. The reproduction, reuse and sales rights regarding the drawings and designs herein are expressly forbidden. It is submitted under a confidential relationship, for a special purpose, and the recipient, by accepting this document shall not be copied or reproduced in whole or in part, nor its contents revealed in any manner or to any person except for the purpose for which it was tendered, nor any special features peculiar to this design be incorporated in other projects.

Drawn by: RB

Design Intent Presidential Neighborhood Trail



1.0 Mile Trail



TRAIL ORIGINATES Sherman and Center Streets

TRAIL DIFFICULTY Easy, Loop Connected Trails

Mile 0.0







Clean Up After Pets Pack In / Pack Out No Motorized Vehicles



Presidential Neighborhood Trail

1.0 Mile Trail →

TRAIL ORIGINATES Sherman and Center Streets

TRAIL DIFFICULTY Easy, Loop Connected Trails

Mile 0.2







Clean Up After Pets Pack In / Pack Out No Motorized Vehicles



Presidential Neighborhood Trail

← 1.0 Mile Trail

TRAIL ORIGINATES Sherman and Center Streets

TRAIL DIFFICULTY Easy, Loop **Connected Trails**

Mile 0.3









Clean Up After Pets Pack In / Pack Out No Motorized Vehicles



Presidential Neighborhood Trail

1.0 Mile Trail

TRAIL ORIGINATES Sherman and Center Streets

TRAIL DIFFICULTY Easy, Loop Connected Trails

Mile 0.6











Presidential Neiahborhood Trail

1.0 Mile Trail

TRAIL ORIGINATES Sherman and Center Streets

TRAIL DIFFICULTY Easy, Loop Connected Trails

Mile 0.8







Clean Up After Pets Pack In / Pack Out No Motorized Vehicles



Presidential Neighborhood Trail

Presidential Neighborhood Trail



Presidential Neighborhood Trail

1.0 Mile Trail

TRAIL ORIGINATES Sherman and Center Streets

TRAIL DIFFICULTY Easy, Loop **Connected Trails**

Mile 0.9



Pack In / Pack Out No Motorized Vehicles





00 Clean Up After Pets

08

TRAIL ORIGINATES Sherman and Harrison Streets

TRAIL DIFFICULTY Moderate, Loop **Connected Trails**

Mile 0.0











Clean Up After Pets Pack In / Pack Out

No Motorized Vehicles



White Rocks Trail



White Rocks Trail

1.0 Mile Trail

TRAIL ORIGINATES Sherman and Harrison Streets

TRAIL DIFFICULTY Moderate, Loop **Connected Trails**

Mile 0.2









Clean Up After Pets Pack In / Pack Out No Motorized Vehicles





White Rocks Trail

1.0 Mile Trail

TRAIL ORIGINATES Sherman and Harrison Streets

TRAIL DIFFICULTY Moderate, Loop **Connected Trails**

Mile 0.4







Clean Up After Pets Pack In / Pack Out No Motorized Vehicles



White Rocks Trail

1.0 Mile Trail

TRAIL ORIGINATES Sherman and Harrison Streets

TRAIL DIFFICULTY Moderate, Loop **Connected Trails**

Mile 0.6







Clean Up After Pets Pack In / Pack Out No Motorized Vehicles



White Rocks Trail

White Rock Peak 🔷

1.0 Mile Trail

TRAIL ORIGINATES Sherman and Harrison Streets

TRAIL DIFFICULTY Moderate, Loop **Connected Trails**

Mile 0.8







Clean Up After Pets Pack In / Pack Out No Motorized Vehicles



White Rocks Trail

1.0 Mile Trail

TRAIL ORIGINATES Sherman and Harrison Streets

TRAIL DIFFICULTY Moderate, Loop **Connected Trails**

Mile 1.0







Clean Up After Pets Pack In / Pack Out No Motorized Vehicles



White Rocks Peak

TRAIL ORIGINATES Sherman and Harrison Streets

TRAIL DIFFICULTY Moderate, Loop **Connected Trails**

Mile 0.1







Clean Up After Pets Pack In / Pack Out No Motorized Vehicles







A₿ 1876 🗞

rberberich@bdtaid.com

417 Kansas City Street

Rapid City, SD 57701

Contact: Ray Berberich

605-430-5170

ARCHITECTS & DESIGNERS

Project: Trail Signage

Prepared for: The City of Deadwood Deadwood, South Dakota

SOUTH DAKOTA

Client Contact: Kevin Kuchenbecker Historic Preservation Officer Department of Planning & Preservation 605-578-2082 Office 605-641-5568 Mobile kevin@cityofdeadwood.com

Date: 04/06/2020 Revisions:

The sole purpose of all drawings is to express visual design intent only and is not intended for actual fabrication purposes. Reasonable effort and judgment has been made to interpret applicable MUTCD, ADA and other federal, state and local laws, rules, codes, ordinances and regulations as they apply to this project. Upon the awarded bid and/or acceptance of these design drawings the sign fabricator(s) and/or contractor(s) shall have complete and full responsibility for all final selected materials, engineering methods, fabrication methods, permitting, installation and to assure that the projec and all sign types are in compliance. Verify all information provided. Shop drawings are required.
When engineered drawings are required all drawings are to be sealed and signed by a Registered PE within the state where the project is located.

This document is the sole property of BDT Architects & Designers, Inc., and all drawing are protected under US copyright law. The reproduction, reuse and sales rights regarding the drawings and designs herein are expressly forbidden. It is submitted under a confidential relationship, for a special purpose, and the recipient, by accepting this document shall not be copied or reproduced in whole or in part, nor its contents revealed in any manner or to any person except for the purpose for which it was tendered, nor any special features peculiar to this design be incorporated in other projects.

Drawn by: RB

Design Intent Mickelson Trail



Project: Trail Signage

Prepared for:
The City of Deadwood
Deadwood, South Dakota

Client Contact:
Kevin Kuchenbecker
Historic Preservation Officer
Department of Planning &
Preservation
605-578-2082 Office
605-641-5568 Mobile
kevin@cityofdeadwood.com

Date: 04/06/2020 Revisions:

The sole purpose of all drawings is to express visual design intent only and is not intended for actual fabrication purposes. Reasonable effort and judgment has been made to interpret applicable MUTCD, ADA and other federal, state and local laws, rules, codes, ordinances and regulations as they apply to this project. Upon the awarded bid and/or acceptance of these design drawings the sign fabricator(s) and/or contractor(s) shall have complete and full responsibility for all final selected materials, engineering methods, fabrication methods, permitting, installation and to assure that the project and all sign types are in compliance. Verify all information provided. Shop drawings are required. When engineered drawings are required all drawings are to be sealed and signed by a Registered PE within the state where the project is located.

This document is the sole property of BDT Architects & Designers, Inc., and all drawing are protected under US copyright law. The reproduction, reuse and sales rights regarding the drawings and designs herein are expressly forbidden. It is submitted under a confidential relationship, for a special purpose, and the recipient, by accepting this document shall not be copied or reproduced in whole or in part, nor its contents revealed in any manner or to any person except for the purpose for which it was tendered, nor any special features peculiar to this design be incorporated in other projects.

Drawn by: RB

Design Intent Powerhouse Park Trail





Powerhouse

Mickelson Trail (109 Mile Trail)

1.3M to city limits

TRAIL ORIGINATES Trailhead

TRAIL DIFFICULTY
Easy, Out & Back or Point to Point

Mile 0.0







Clean Up After Pets Pack In / Pack Out No Motorized Vehicles



Powerhouse Park Trail

Mickelson Trail (109 Mile Trail)

1.3M to city limits

TRAIL ORIGINATES Trailhead

TRAIL DIFFICULTY
Easy, Out & Back or Point to Point

Mile 0.1









Trail

← Homestake Homesta<u>ke</u> Trail

Mickelson Trail (109 Mile Trail)

TRAIL ORIGINATES

TRAIL DIFFICULTY
Easy, Out & Back or

Mile 0.6

4717

4629

Trailhead

Point to Point

1.3M to city limits

Mickelson Trail

(109 Mile Trail)

TRAIL ORIGINATES Trailhead

TRAIL DIFFICULTY Easy, Out & Back or Point to Point

Mile 0.1







Clean Up After Pets Pack In / Pack Out No Motorized Vehicles



Whitewood Creek Trail (Alternate Route)

Mickelson Trail (109 Mile Trail)

1.3M to city limits 1.3M to city limits

TRAIL ORIGINATES Trailhead

> TRAIL DIFFICULTY Easy, Out & Back or Point to Point

Mile 0.6















Mickelson Trail (109 Mile Trail)

Trailhead

Point to Point







Pack In / Pack Out No Motorized Vehicles



Whitewood **Creek Trail** (Alternate Route)

1.3M to city limits

TRAIL ORIGINATES

TRAIL DIFFICULTY
Easy, Out & Back or

Mile 1.3







Clean Up After Pets Pack In / Pack Out No Motorized Vehicles





417 Kansas City Street Rapid City, SD 57701 Contact: Ray Berberich 605-430-5170 rberberich@bdtaid.com

ARCHITECTS & DESIGNERS



Project: Trail Signage

Prepared for: The City of Deadwood Deadwood, South Dakota

Client Contact: Kevin Kuchenbecker Historic Preservation Officer Department of Planning & Preservation 605-578-2082 Office 605-641-5568 Mobile

kevin@cityofdeadwood.com

Date: 04/06/2020 Revisions:

The sole purpose of all drawings is to express visual design intent only and is not intended for actual fabrication purposes. Reasonable effort and judgment has been made to interpret applicable MUTCD, ADA and other federal, state and local laws, rules, codes, ordinances and regulations as they apply to this project. Upon the awarded bid and/or acceptance of these design drawings the sign fabricator(s) and/or contractor(s) shall have complete and full responsibility for all final selected materials, engineering methods, fabrication methods, permitting, installation and to assure that the projec and all sign types are in compliance. Verify all information provided. Shop drawings are required.
When engineered drawings are required all drawings are to be sealed and signed by a Registered PE within the state where the project is located.

This document is the sole property of BDT Architects & Designers, Inc., and all drawing are protected under US copyright law. The reproduction, reuse and sales rights regarding the drawings and designs herein are expressly forbidden. It is submitted under a confidential relationship, for a special purpose, and the recipient, by accepting this document shall not be copied or reproduced in whole or in part, nor its contents revealed in any manner or to any person except for the purpose for which it was tendered, nor any special features peculiar to this design be incorporated in other projects.

Drawn by: RB

Design Intent Mickelson Trail



Project: Trail Signage

Prepared for: The City of Deadwood Deadwood, South Dakota

Client Contact. Kevin Kuchenbecker Historic Preservation Officer Department of Planning & Preservation 605-578-2082 Office 605-641-5568 Mobile

kevin@cityofdeadwood.com

Date: 04/06/2020 Revisions:

The sole purpose of all drawings is to express visual design intent only and is not intended for actual fabrication purposes. Reasonable effort and judgment has been made to interpret applicable MUTCD, ADA and other federal, state and local laws, rules, codes, ordinances and regulations as they apply to this project. Upon the awarded bid and/or acceptance of these design drawings the sign fabricator(s) and/or contractor(s) shall have complete and full responsibility for all final selected materials, engineering methods, fabrication methods, permitting, installation and to assure that the projec and all sign types are in compliance. Verify all information provided. Shop drawings are required.
When engineered drawings are required all drawings are to be sealed and signed by a Registered PE within the state where the project is located

This document is the sole property of BDT Architects & Designers, Inc., and all drawing are protected under US copyright law. The reproduction, reuse and sales rights regarding the drawings and designs herein are expressly forbidden. It is submitted under a confidential relationship, for a special purpose, and the recipient, by accepting this document shall not be copied or reproduced in whole or in part, nor its contents revealed in any manner or to any person except for the purpose for which it was tendered, nor any special features peculiar to this design be incorporated in other projects.

Drawn by: RB

Homestake Trail

Homestake Trail

(to the City of Lead)

1.5M to city limits

TRAIL ORIGINATES
Near Mile Marker 109 of Mickelson Trail

TRAIL DIFFICULTY Moderate, Out & Back

Mile 0.0







Clean Up After Pets Pack In / Pack Out No Motorized Vehicles



Homestake Trail

(to the City of Lead)

1.5M to city limits

TRAIL ORIGINATES
Near Mile Marker 109 of Mickelson Trail

TRAIL DIFFICULTY Moderate, Out & Back

Mile 0.2





Clean Up After Pets Pack In / Pack Out No Motorized Vehicles

RECREATION DEADWOOD

Homestake Trail

(to the City of Lead)

1.5M to city limits

TRAIL ORIGINATES Near Mile Marker 109 of Mickelson Trail

TRAIL DIFFICULTY Moderate, Out & Back

Mile 0.4





Clean Up After Pets Pack In / Pack Out No Motorized Vehicles RECREATION DEADWOOD

Homestake Trail

(to the City of Lead)

1.5M to city limits

TRAIL ORIGINATES Near Mile Marker 109 of Mickelson Trail

TRAIL DIFFICULTY
Moderate, Out & Back

Mile 0.5





Clean Up After Pets Pack In / Pack Out No Motorized Vehicles



Homestake Trail

(to the City of Lead)

1.5M to city limits

TRAIL ORIGINATES
Near Mile Marker 109 of
Mickelson Trail

TRAIL DIFFICULTY Moderate, Out & Back

Mile 0.6







Clean Up After Pets Pack In / Pack Out No Motorized Vehicles



Homestake Trail

(to the City of Lead)

1.5M to city limits

TRAIL ORIGINATES
Near Mile Marker 109 of
Mickelson Trail

TRAIL DIFFICULTY
Moderate, Out & Back

Mile 0.8







Clean Up After Pets Pack In / Pack Out No Motorized Vehicles



Homestake Trail

(to the City of Lead)

1.5M to city limits

TRAIL ORIGINATES Near Mile Marker 109 of Mickelson Trail

TRAIL DIFFICULTY Moderate, Out & Back

Mile 1.0







Pack In / Pack Out No Motorized Vehicles



Design Intent

12

(a)



Project: Trail Signage

Prepared for: The City of Deadwood Deadwood, South Dakota

Client Contact: Kevin Kuchenbecker Historic Preservation Officer Department of Planning & Preservation 605-578-2082 Office 605-641-5568 Mobile kevin@cityofdeadwood.com

Date: 04/06/2020 Revisions:

The sole purpose of all drawings is to express visual design intent only and is not intended for actual fabrication purposes. Reasonable effort and judgment has been made to interpret applicable MUTCD, ADA and other federal, state and local laws, rules, codes, ordinances and regulations as they apply to this project. Upon the awarded bid and/or acceptance of these design drawings the sign fabricator(s) and/or contractor(s) shall have complete and full responsibility for all final selected materials, and full responsibility for all final selected materials, engineering methods, fabrication methods, spermitting, installation and to assure that the project and all sign types are in compliance. Verify all information provided. Shop drawings are required. When engineered drawings are required all drawings are to be sealed and signed by a Registered PE within the state where the project is located.

This document is the sole property of BDT Architects S Designers, Inc., and all drawing are protected under US copyright law. The reproduction, reuse and sales rights regarding the drawings and designs herein are expressly forbidden. It is submitted under a confidential relationship, for a special purpose, and the recipient, by accepting this document shall not be copied or reproduced in whole or in part, nor its contents revealed in any manner or to any person except for the purpose for which it was tendered, nor any special features peculiar to this design be incorporated in other projects.

the state where the project is located.

Drawn by: RB

Design Intent Homestake Trail



